Exploration and the international fur trade brought the first white man to what is now the State of Minnesota.

In 1680 Father Louis Hennepin stood at the only major cataract in the Mississippi River and named it for St. Anthony of Padua. In a true sense St. Anthony Falls became the cradle of Minnesota history with the establishment of Fort Snelling and the cities of St. Paul and Minneapolis. At various times Minnesota was under the flags of France, England and Spain. With the Louisiana Purchase, it became part of the territories of Louisiana and Indiana. At one time or another Missouri, Illinois, Michigan, Wisconsin, Iowa, and what are now the states of North and South Dakota were all part of the Minnesota Territory.



## St. Anthony Falls as it probably looked in Father Hennepin's time. — In the Morning of its Glory -

The Minnesota Territory was formed on March 3, 1849 and became a state on May 11, 1858. This was a unique period in the postal history of our nation because of the emergence of the envelope and the adhesive postage stamp. Thus we have an interesting and colorful combination of folded letters and envelopes with or without postage stamps as well as the late usage of the territorial postmarks on patriotic covers of the Civil War.



Henry O. Hougton by Gambridge

**ST. PAUL** This folded letter bears the Type I handstamp dated January 13, 1850 which comes in both red and black. It originated at "Long Prairie Dec. 28, 49", and it was carried to St. Paul by a Mr. Lowry and placed in the Post Office. He was on his way to Washington with three Indian chiefs.

The writer is Maria the sister of Henry Oscar Houghton, the founder of the Houghton Mifflin Publishing Company, and to whom the letter is addressed.

To quote Maria in part: "We are now two hundred miles above Red Wing rapidly approaching as you see the Queens dominions (Canada) - The Indians at Red Wing were all away on their winter hunt (thus no Indians to teach) -We are now among the Winnebagoes and engaged in the same school - the Winnebagoes are much in advance of the Sioux and other tribes - You will find our location on the map as far north as 46 north latitude on Long Prairie River -The Indians declare the country is nothing but a large lake and that is the cause of the bad roads". Then on January 1, 1850 she adds "Happy New Year to you a beautiful day of eighteen fifty has dawned upon us" and then closes with "Our Post Office address is St. Paul, Minesota Tery - It is one hundred fifty miles from Long Prairie".

The Minnesota Territory

Fort Inelling -May 29th 1103 my Dear Thip. The arrived late lash night at the Paul - and came up I will write you to morrow ( Sunday ) Amd. George. J. Fuller Care of lol. Long. M.S. N.

SAINT PAUL Cover shown bears the Type II handstamp and is rated 5 cents collect.

The writer is George Fuller, U.S. Army Engineer, who has just arrived at Fort Snelling to take part in a survey of the fort and the military reserve. 1853.



ed Rand . Minnelota Territory

**SAINT PAUL.** Cover originated at Dayton, Ohio to Martin McLeod in St. Paul, M.T. Here it was forwarded to Lac qui Parle 5 cents collect. This postmark comes in black, red, green and dark blue. (See all 4 in this exhibit.) McLeod was a pioneer fur trader with the Indians representing the American Fur Company. He came to the Minnesota country in 1836 and was in charge of trading posts successively at St. Croix, Traverse des Sioux, Big Stone Lake, Lac qui Parle and Yellow Medicine.

Mynun Miley How of Rep. Mrs. Mary C. Chaubulain Robins - Mast P. Office Reonia County 2-10-1853





**SAINT PAUL** The two covers on this page bear the Type II handstamp which comes in black, red and green. It also comes with or without the U.S. Paid 3 with stars. This little paid handstamp is known only in black or red.

m-paid lip Hausen & Emission Manufectures of Pites 1 et m Slo 185R



#### TEN CENT 1847 USED FROM THE MINNESOTA TERRITORY.

After 140 years the first cover bearing an 1847 stamp from the Minnesota Territory has been found. Post Office records shown that on February 4, 1851 the postmaster at Saint Paul received and signed for 200 five cent and 900 ten cent stamps of the 1847 issue. Eight days later J.Ridgway Jenks posted the above cover bearing a ten cent 1847 stamp. It is tied by the type II postmark of SAINT PAUL MIN.TER. FEB 12. There is no year date but the time frame makes it 1851. The 1847 issue was declared invalid on July 1,1851. This is also the earliest known use of an adhesive postage stamp from the Minnesota Territory.

#### \*\*\*\*\*\*\*\*\*\*\*\*\*\*\*\*\*\*\*\*\*\*\*\*\*\*\*\*\*\*\*\*

Jenks was the brother of Governor Ramsey's wife. He operated a drug store in partnership with Dr. David Day. See following page for cover bearing the corner card of DAY & JENKS. Also note top cover above bearing the cornercard of JENKS & OGDEN to whom the cover is in care of. A local usage by BLOOD'S PENNY POST PhilaD JAN 171859.

W. J. Sentes Esq 106 North 3d. Sl. Philadelphia Pa. BREE CLAPPI

SAINT FAUL. The two covers on this page are from the same corresponence as the "10¢ 1847" cover on opposite page. Cover ABOVE bears a 3¢ orange brown (Scott #10), canceled by a red PAID, and the Type II postmark struck in red. No year date but probably 1851. Cover BELOW bears a corner card of DAY & JENKS. It is prepaid with the 3¢ stamp of the 1857 issue and and tied by the Type III postmark - SAINT PAUL Min./AUG 7 1860.





THE ONLY KNOWN 1847 COVER ADDRESSED TO THE MINNESOTA TERRITORY The cover shown above originated at "GOSHEN N.Y. JUL 6" 1849 and is the earliest known use of a adhesive postage stamp INTO the Minnesota Territory. No usage of the 1847 stamps FROM Minnesota are known although 200 five cent and 900 ten cent stamps were receive from Washington by the St.Paul postmaster on February 4,1851. For many years a rumor has persisted that there is a 5 cent used on cover from St.Paul, but it has never surfaced - only that someone told someone that they had been told that there was one. The day may come when such a cover with a five cent or a ten cent stamp will show up. It is possible!

Alexander Wilkin, to whom the cover is addressed, came to St.Paul, following his service as a captain in the Mexican war, in 1849. At various times he was engaged in a law practice and at one time was the U.S.Marshall for Minnesota. In 1851 to 1853 he was secretary of the territory and in 1855 he went to the Crimea to study the Crimean war. In 1861 he organized the first company of the First Minnesota regiment and in 1862 he became the colonel of the Ninth Minnesota in the Civil War. Wilkin was killed in the battle of Tupelo,Mississippi on July 14,1864. Wilkin county was named for Alexander Wilkin.

"Chronicle & Register" Print, St Paul.


ST. PAUL, 1035 alway 19. - 185 /

Pin :

I have the agreeable duty of informing you of your election as a member of the "Minnesota Historical Pociety."

El minary object of this Association is the collection and preservation of a Library ; allin-

Minnerola Hist' Poriey.



# NOTICE Of the establishment of the Land Office for the CHIPPEWA LAND DISTRICT, in the TERRITORY OF WISCONSIN.

# TREASURY DEPARTMENT, GE.VERAL LAND OFFICE, April 7th, 1848.

IN pursuance of the first section of the act of Congress, entitled "An act to create an additional land district in the TERRITORY OF WISCONSIN, and for other purposes," approved March 3, 1847, I do hereby declare and make known, that the land office for the district created by said act is established at the "FALLS OF ST. CROIX RIVER," in said Territory ; the site this day designated by the PRESIDENT of the United States.


Given under my hand at the City of Washington this seventh day of April, Anno Domini one thousand eight hundred and forty-eight.

By order of the President :

RICHARD M. YOUNG, Commissioner of the General Land Office.

B. A. Whitney Esg. has been nominates for Register and Gent Samuel Leech of Driney Ill' for Recime - This nominations are still pursing heper the denato - april 13/48 - 18. M. South.





**SAUK RAPIDS** When Minnesota became a state on May 11, 1858 the Postmaster altered the territorial cancel by cutting out the T and leaving the M to denote statehood. See cover below.





Elear Water M. J.

Chartwater Sept Stayne Co Mar Solow & Peet Muntintan Mayne Co Penna

**CLEAR WATER** This Post Office was established on January 11, 1856 in Wright County. The name was changed to one word -CLEARWATER - on December 1, 1895.

Cottage Grove Fire Furber P.M.



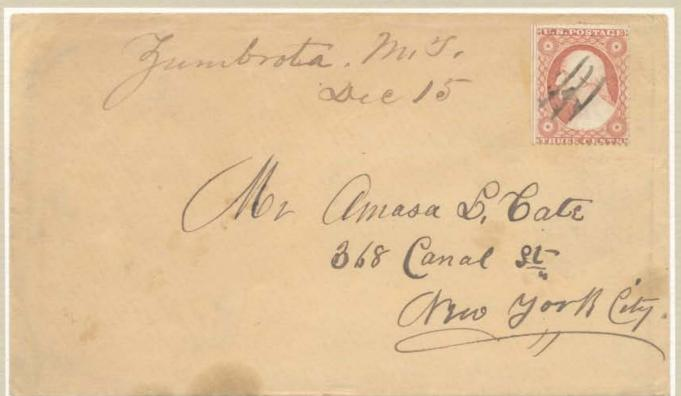
COTTAGE GROVE This Post Office was established on December 19, 1849 in Washington County. The cover shown bears the official frank of its first Postmaster P.P. Furber.


Contral Point m.t. OFFICE AND ADDRESS AND ADDRESS Sept 29 Mr. George Palmes St. Paul. Minnesola

**CENTRAL POINT** Post Office was established on October 22, 1855 in Goodhue County. It was discontinued August 7, 1860.

Mrs Laisd & lo Confinenci Minn

Jumbrota. M. J.





**ZUMBROTA** The Post Office was established on June 15, 1857 in Goodhue County. It received its name from the Zumbro River on which it is located. The Sioux name for this river was Wazi Oju. See Wasioja in this exhibit.





Claremont, 16. 7, May 9 ALINE STREET Alt Curtis & Thayre Cartersville Geo


Claremont,

CLAREMONT The Post Office was established on January 24, 1856 in Dodge County. Named for Claremont, N.H., whence several of its settlers came, including George Hitchcock, its first Postmaster.

Some of the early Postmasters used Minnesota or abbreviations thereof and left out the word "territory".











MINNEISKA Post Office established as Mount Vernon on October 22, 1852 in Wabasha County. The name was changed to MINNEISKA on March 5, 1856.

O Mum 180to

**NEWBURG** The Post Office was established on July 19, 1855 in Fillmore County. In 1859 the spelling was changed to NEWBURGH and then changed back to NEWBURG in 1895. It was discontinued on June 30, 1902.

There is no year date on the cover, but it could very well be territorial usage.

Baileys Forde ui. Co,

Silver breek M. J. Nov. 27.

**SILVER CREEK** Post Office was established on January 30, 1856 in Wright County. It was discontinued on December 23, 1863. Named for the creek that runs through the village.

Silver Creek M. J. 26 Nov. 185%. Dear Father, I know you have been expecting a letter from my for a long time; & I have " been intending, every day, to write, but each day I have found ten fold more than I could do, which second absolutely necessary to be done, to be in any tolerable readiness to meet the severe winter, which all here seem to be expecting. To I have not taken time to write, but hope soon to have time to harpon That, Hall other duties I have been constrained to omit. 1 SI A SI ' lal 6. G Silver breek M. J. Nov. 27. - Bor 0 1 on 6 Mr. Benj: F. Mood 41 irred Mystminster isota Mars.

Sep. t 10 th (193 Millon \_ Maseen Co. elbenn. . Alex Stewart - Dear sur - you will doubtles be " surpressed at reciency a communication from such a source in and about its contents, but the enclosed asticle which I take from a copy of the St Faul weekly house to d me to ask a boon of you notwethstanding we I have no t tion whereby , to exect unt of our Mr et, J. Stewart. om be to A corecia , chim e then just sp. reer Land Blacker st. Menyork. A this us hanga Carpenter weeld abrild a stinely the following me, I by procuring twenty a five dollars afon credit (which we expected to " be able to por the course of the season) succeeded in finishing the outside of it. Hard times then coming upon as effectually precluded the Imidility at making any Souther insprovements or even acting the means

another of our eletting has been worn out - the same of household

comforts & conveniences - methout the means of procuring more



WILTON The Post Office was established on June 4, 1856 in Steele County. On February 27, 1857 it became part of the newly formed Waseca County. It was discontinued on July 27, 1881.

Alexander T. Stewart, to whom the letter is addressed, was one of New York's richest merchants. During his life he gave vast amounts of money to charity. People from all walks of life wrote to him for help - money, loans, and whatever else he might have. He responded to many and this letter is the plea of a Minnesota pioneer for such help.

Humprey Whitfield Seilio bentre buyuga Count Pun Salamanna Sala 23/58

Pin- di land in y 231. 23/58

**PINE ISLAND** Post Office was established on September 12, 1856 in Goodhue County. It was called Wa-zee-wee-ta by the Indians and was a favorite wintering spot where they were protected from the winds and storms by the tall pines.





**PRESTON** The Post Office was established on March 1, 1856 and is the Seat of Fillmore County. It was settled in 1853 by John Kaercher and named after his millwright, Luther Preston. Preston was also the first Postmaster.

Marinettills Dec 10th 1850

Dec 10th 120 Mrs Annia & Auchbard Winchester Chlank baunty, Kentuck

MARINE MILLS Post Office was established on April 25, 1848 in St. Croix County, Wisconsin Territory. On October 27, 1849 it became part of the newly formed Washington County. The name was changed to MARINE ON SAINT CROIX on March 22, 1917 and it is presently in operation.

About 1838 the Marine Lumber Company of Marine, Ill. began lumber operations on the St. Croix River - thus the name MARINE MILLS.





853

MARINE MILLS Post office was established on April 25, 1848 in St. Croix County, Wisconsin Territory. On October 27, 1849 it became part of the newly formed Washington County. The name was changed to Marine on Saint Croix on March 22, 1917 and it is presently in operation.

About 1838 the Marine Lumber Company of Marine, III. began lumber operations on the St. Croix River — thus the name Marine Mills.

S. W. MORFORD DEALER IN CROCERIES, DOOTS, SHOES, LEATH SHOE-FINEINGS, &c 4c. Occatonna, Min. Ab Jaurely D

OWATONNA The post office was established on August 16, 1855 and is the Seat of Steele County. The name is derived from the Sioux word meaning "Straight River".

Stillwurps mid Paris Gent George Monez Junneyor General Dubuque Mail

Stillinger m

**STILLWATER** The Post Office was established on January 14, 1846 in St. Croix County, Wisconsin Territory. Then on December 18, 1850 it became the Seat of Washington County in the newly organized Territory of Minnesota.

The cover shown above was used on July 29, 1848, just 61 days after Wisconsin became a state and about seven months before Minnesota became a territory. Stillwater was located on the St. Croix River and was an important lumber and steamboat center. Note postmark which reads: "Stillwater *Wis/* July 29".

6. P. Myman, Jaylors Falls, Minnesota.



The Minnesota Territory STILLWATER 1853 I BEE fall after your levele was through on the rever to come and see you but there it is just as he said to me after he was hurt there was no use to make any calculations ahead for any thing for he never had such a good prospect about as he had this spring he left home on Thursday in better health than he had for years and it seemed that he deas growing younger his health was so good for The last two years that he was like a new man attoget on the next wednesday & received a telegraph dispace to come to him amediately for he was hurt Swent to him as soon as steam would take me fraver knew his foot was off untile he told me himself the first week that I want him he was as happy and contented as could be but as soon as the fever set in Then


Stillanter Min - Ler - Jab 17. 1851 Deer mole I have not fingeter you Even though I have not reliables you Anen I have Enter the minstey I have (had an marand armspondence and a graity morand of daily duties I Think that it would be componenticly a Eng minter to perfim the holows By a regular puster - last it is not an Eng Mussimmy I have the third a ling And my Things to him Which you will Ne able to learn from this - I three told this that I mileraled brisiting the East E tr. this of the commenced a Phinch 10 the Stillwalu mr. Il sot a Heby 11 3 12 + it com Daniel Safford Est horiton Presbyten thing for assex ci + Arnit newyork In Themade 1851



ST:LLWATER The maps shown above locate Stillwater as well as the St. Croix, Minaesota and Mississippi rivers.

The cover shown was used on September 16, 1852.





LE SUEUR Post office was established on August 4, 1852 in Dakota County. When Le Sueur County was formed on March 5, 1853 it became the County Seat of that county. It was named for a French fur trader and explorer, Pierre Charles Le Sueur.



TWENTY FOUR CENT RATE TO GREAT BRITAIN

STILLWATER The post office was established on January 14, 1846 in what was then St. Croix County, Wisconsin Territory. On December 18, 1850 it became the Seat of Washington County in the newly organized Territory of Minnesota. Stillwater is located in the beautiful valley of the St. Croix River and was an important lumber and steamboat center.

Malashaw may 5th /14h



WABASHAW During the territorial days the name was spelled Wabashaw but sometime before 1875 the Post Office changed the spelling to WABASHA as it is today. The Post Office was established on December 15, 1842 in what was then the Iowa Territory. It was discontinued on July 27, 1844 and then on March 9, 1848 it was re-established as **Nelsons Landing** in what had become the Wisconsin Territory. On January 22, 1850 the name was changed back to WABASHAW in the newly formed Minnesota Territory and it became the Seat of Wabasha County.

Its name comes from a hereditary line of Sioux chiefs who bore the name Wapashaw which was corrupted to Wabashaw and finally to WABASHA.

The cover shown above was used on May 5, 1844 when Wabashaw was only a trading post and Indian village. The cover below was used on July 6, 1857 and both covers have the spelling as WABASHAW.

bated July 57 TJU Rev. 10th / 3 0 Samt. J. Hidmore Es 66 Wall of Hen york leity







**ROCHESTER** The Post Office was established on March 9, 1855 and is the Seat of Olmsted County. It was named for the city of Rochester, New York and is the home of the world famous Mayo Clinic.





An Ozman Mich 2 4747853 Smr. B. H. Deonard apl 25th Skaneateles Onondaga Co. ROCHESTER MINN TERR Nº York a.m.68



ROCHESTER M.T. MAR 17,1858. Cover bears the Type II postmark.

Little Cauceda Min Margad, In

Tittle Canceda Mi marged, my M. Chilip 6. Jeniese Ballimori Merrilin

Little Canada Minn May 21. Post Office was established in Ramsey County on April 17,1852 and discontinued on April 10,1876. There is no year date so it may or may not be territorial use.

(No. 8.) Post Office Department, CONTRACT OFFICE, July 11 185 %. Sir : The Postmaster General has changed the of the Post Office heretofore nance called High Island , in the County of Sibley , and State of Mimerola 10 Acio Auburn and appointed I Scantle burg Postmaster. It is on mail wate No. 140 2 y from Hari bault 10 Breckinnidge Respectfully, your obedient servant, POST OFFICE DEPARTMENT, Official Business. Postmaster at rechundge) Davielo Munerata Len



Type I




**FARIBAULT** During the territorial period the Postmaster used two handstamp cancels as represented by the covers on this page. The one above is Type I, the one below is Type II a which is the same as Type II without the date in the center.





Type IIa




Type II





MINNEAPOLIS M.T. Post Office established in Hennepin, County on January 7,1854.Both covers bear the Type II postmark and are prepaid with the stamps of the 1851 issue. No year dates, butlikely territorial usage.

Mifs Dulia M. Mygatt Oxford Chewange Co New York



SUSPENSION BRIDGE BETWEEN ST. ANTHONY, MINNEAPOLDS, MISSISSIPPI RIVER.

Dan Cone a lea Will N.U. They -6 27 I lald and when



MINNEAPOLIS The Seat of Hennepin County was founded in 1849 by Col. John H. Stevens. The Post Office was established on January 7, 1854.

1330

The name was compounded from Minnehaha and the Greek word "polis" meaning city.

hreempl here and 160 alla 1 loc from The mild & c. He money to pay for de helpi decided to sele in

ander my & End 3 (He John Dethumon nonchivoor minesota

**MINNEAPOLIS** Two covers addressed to the Minnesota Territory. Origin of the cover shown above is not clear, but on arrival at the Minneapolis Post Office it was canceled and forwarded to Northwood, Minnesota "fwd 3".

John. P. Shammay. C

VIEW OF MINNEAPOLIS, OPPOSITE ST. ANTHONY, MINNESOTA. muneipelis Plan lunsin - may 16/62 I have just punchase the fob of Securing your titles in It Cloud. I get all we bought Lecht 13 of one lot. which we shall also get by thy - The bile gephences I lend you also a statement of our de. I bere pained to be oblegie to make there appende for you. but it is just what I am compeled to do to protect my rely and what all have to do also are able. As you are see many the sphences I have made good out of the Doo loan to Bofferding and which I sold to M. Yerran for IN Clude dit. The trade terms out to be a good one, one by which you are better of wide by 1370 or 2000 Than you under have been of I had not made is. The Lots in It blend one A. Shol and will menere ropidly in velue. It is not to highly to say That they are with 200 Each

1 tester Oquator Mar Marriend Call Your letter was duly received some two weeks ago but , have not had time ince to answer it until this afternoon and o wight to be in some defferent business this afternow but do not throw when I shall get another Opportunity to conte if to not improve this one, block here " an bound with ant Salt River iller mereto hear P.C. tra Vanna Bruch

LE SUEUR The Post Office was established on August 4, 1852 while in Dakota County. Then with the formation of Le Sueur County in 1853, it became the County Seat until it was succeeded by Le Sueur Center in 1876.

The letter shown was written on board the Steamer EQUATOR on May 17, 1857 by the clerk of the boat. They were on their way up the Minnesota River: "We are now started on a trip to the Upper Indian Agency called Red Wood. It is over four hundred miles by river and not quite two hundred miles from St. Paul by land - we have Eighty Soldiers on board and their supplies and the balance of our load is Indian Goods - there are a few ladies on going up for a pleasure trip - we shall do all in our power to please them."

STEAMER EQUATOR A side-wheeler of 61 tons. Built at Beaver, Pa. in 1853 for the Upper Mississippi, St. Croix and Minnesota River trade. It was wrecked in a great storm on Lake St. Croix in April of 1858.

up and back, we have light doldiers on board and their Supplies and the ballance of our load is Indian Goods There are affear ludies on going cap for a pleasure trip we shall

My Dear Fer, Our place has not rether christing ton have? I wrote you a long time duce, t when I lette thought of being here now, but my return journey having been strangely delays by coudes not then fore seen, her fin my power thave prevente allogether had they been foresearch has been proper that I should write again that you may be addiesed of my whereabouts . - Wills So the circumstances under ene ma couring your wen leacoured uct D Fairbault Mr. 5 Dece 13 in Herenge, Secking yp, Julysical and no lign dediesto tur Soluce, yet Henry Ingrahow En is acquointe to tapera other per Rockland in talgering Lincola leo Marie t my section D Pari is wde night de No though my health + Sheighto - and al tereft shew the own whether It ing misfortune course, which shipt me of all my property. If the coming of a life time and I must conferts, at the same

Paid 3 x Farbault The 5 Dear 13 ch

FARIBAULT Post Office was established on June 29, 1853 and is the Seat of Rice County. It is named for Alexander Faribault, one of the early fur traders with the Indians.

physiciany in deferent ports of the country - and they de con cured in the finear that medicene alone could do but little good that Invedente withdrawd funde propessional taban, a change of secret robjects of thight were demanded In my Cate - that a pavalysing of the entrie left trace



CONCORD, M.T. Post Office was established on August 8,1856 and discontinued August 31,1906.No yeardate on the two covers shown. Loacted in Dodge County.

FREE Honry Mrs , Olizadoury Springle Crawbord be Permisula Thomas Bouman Ery

R. Stewton Erg. EST Rymonth Chenango . St. 3. 1856 Terrs . In haster me Post marter)



PALESTINE MIN SEP 9. The P.O. was established in Hennepin County on July 18, 181855. The name was changed to OSSEO on September 18, 1856, as it is today. Although the name changed, the style and size of the two postmarks shown are very much the same! Dates of usage 1856/1857.



Mes the Througson Fintonnill Genessee Co Mich 1857